

Jane Christenson, Assistant County Executive Officer City of Rocklin • July 27, 2021

Background



- Census completed every 10 years
- Impacts funding for schools, infrastructure, housing, and more
- Shifts in population growth help inform redistricting process
- Helps define legislative district boundaries
- Assures compliance with Voting Rights Act

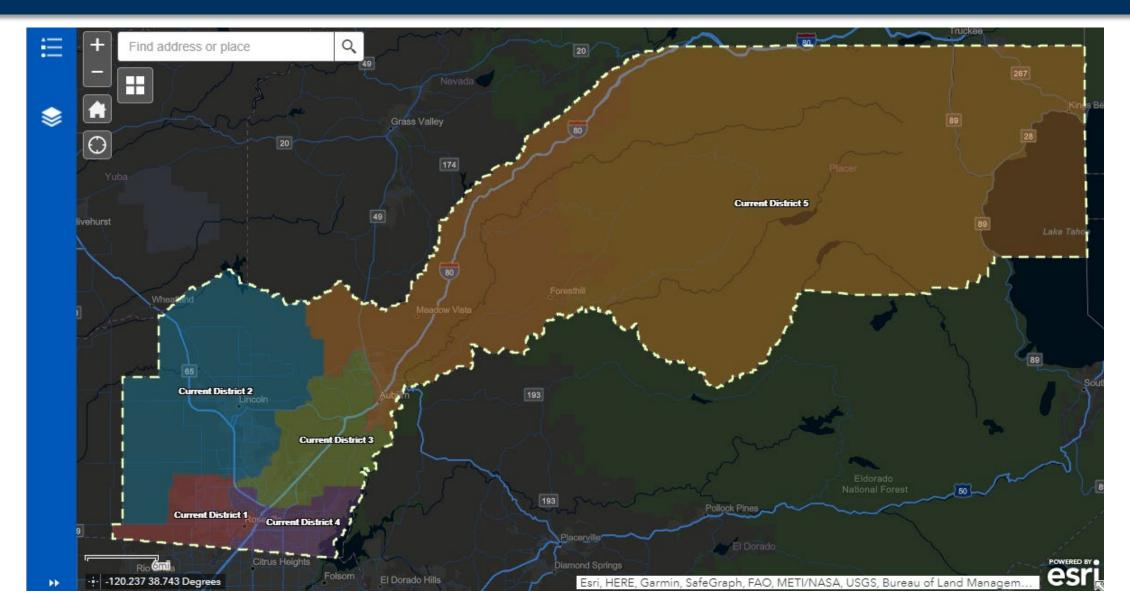
CA Elections Code



- Provides basic criteria and process
- Aligns with Voting Rights Act
- Must consider in this order:
 - 1. integrity of neighborhoods and communities of interest
 - 2. integrity of cities and census designated places
 - 3. natural and artificial barriers, including streets
 - 4. geographic compactness

Current Supervisorial Districts





Current Timeline



Compressed map review due to data delays



First Advisory Commission Meeting



Public Forums



Delivered



Draft Maps Published



Adoption Hearing

Public Outreach and Education		ation C	Community Meetings		Public Hearings		
MAY	JUN	JUL	AUG	SEPT	ОСТ	NOV	DEC

Current Timeline Concerns



Under the current timeline, Placer has roughly **7 weeks** to draft maps, obtain public input, draw final maps, and submit them for BOS approval.

AUGUST 2021								
MON	TUE	WED	THU	FRI	SAT	SUN		
						1		
2	3	4	5	6	7	8		
9	10	11	12	13	14	15		
16	17	18	19	20	21	22		
23	24	25	26	27	28	29		
30	31							

SEPTEMBER 2021								
MON	TUE	WED	THU	FRI	SAT	SUN		
		1	2	3	4	5		
6	7	8	9	10	11	12		
13	14	15	16	17	18	19		
20	21	22	23	24	25	26		
27	28	29	30					

OCTOBER 2021								
TUE	WED	THU	FRI	SAT	SUN			
			1	2	3			
5	6	7	8	9	10			
12	13	14	15	16	17			
19	20	21	22	23	24			
26	27	28	29	30	31			
	5 12 19	TUE WED 5 6 12 13 19 20	TUE WED THU 5 6 7 12 13 14 19 20 21	TUE WED THU FRI 1 5 6 7 8 12 13 14 15 19 20 21 22	TUE WED THU FRI SAT 1 2 5 6 7 8 9			

OCTOBED 2024

NOVEMBER 2021								
MON	TUE	WED	THU	FRI	SAT	SUN		
1	2	3	4	5	6	7		
8	9	10	11	12	13	14		
15	16	17	18	19	20	21		
22	23	24	25	26	27	28		
29	30							


State receives Census data from Feds Placer receives adjusted Census data

Map approval ordinance deadline

SB594 Legislation



- Placer County, CSAC, UCC, RCRC, CalCities, and CSDA sent letters outlining our concerns to the State of California
- ■SB 594 pending to address timeline issues



2021 Redistricting Timeline



Jan 26, 2021 Feb 9, 2021 2021 Redistricting Process/Timeline Update to BOS

Feb-May 2021

Staff Analysis of Preliminary Census Data
Staff Advocacy for SB 594 on State Map Deadlines/Requirements

2021 Redistricting Process/Timeline Update to BOS

June 24, 2021

Advisory Redistricting Commission Workshop #1

July-Sep 2021

Community Outreach/Subregional Informational Meetings

Fall 2021

Advisory Redistricting Commission Workshops (dates TBD)

Nov-Dec 2021

BOS Consideration/Action on Revised Boundary Map

Outreach Strategy



- Redistricting website & survey
- News releases & media outreach
- Social media posts and events
- Weekly newsletters & email blasts
- Regional stakeholder engagement
- Subregional community information meetings

GET UPDATES

Subscribe to updates about the Placer County Redistricting Commission's work to redraw the supervisorial boundaries.

Redistricting determines which neighborhoods and communities are grouped together into a supervisorial district for purposes of electing a Board of Supervisor member. You have an opportunity to share how you think district boundaries should be drawn to best represent your community.



	-
Redistricting Placer Notifications	Th di pu yo
reconstrucing I meet I confections	
Subscribe now to receive notifications about Redistricti meetings.	
Email*	
name@example.com	
By checking this box, you consent to our data privac	



How to Participate Now









Visit placer.ca.gov



Sign up for updates



Take the survey

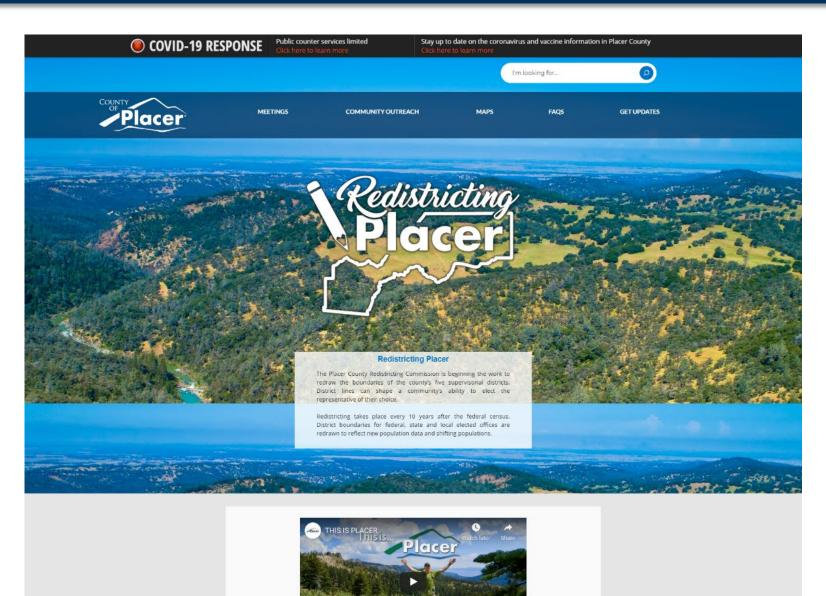
Public Outreach and Education

MAY JUN JUL

placer.ca.gov/redistricting



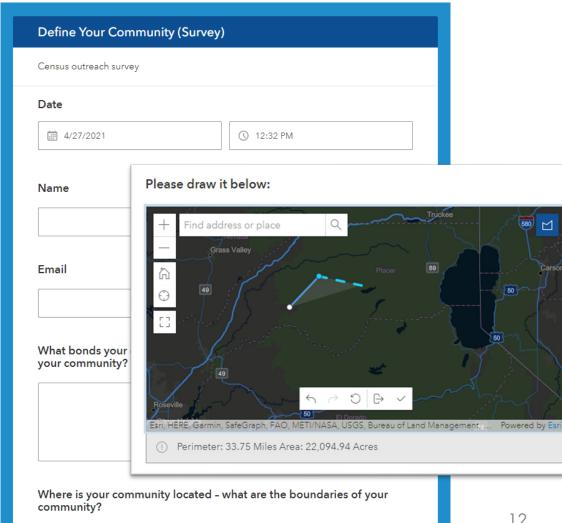
- Public meeting schedule
- FAQs
- Mapping hub
- Subscribe to updates
- Define your community survey



Define Your Community Survey



- What bonds your community?
- Where is your community located?
- Why should the community be kept together – or separate from another area?
- Draw your community using the mapping tool.



Mark Your Calendars













Community Meetings

Commission Hearings

JUL AUG SEPT

OCT

NOV

DEC

Final Maps Approved

• Redistricting 101 Video







Jane Christenson, Assistant County Executive Officer City of Rocklin • July 27, 2021